PLANNING COMMISSION AGENDA **COEUR D'ALENE PUBLIC LIBRARY LOWER LEVEL, COMMUNITY ROOM 702 E. FRONT AVENUE**

AUGUST 11, 2015

THE PLANNING COMMISSION'S VISION OF ITS ROLE IN THE COMMUNITY

The Planning Commission sees its role as the preparation and implementation of the Comprehensive Plan through which the Commission seeks to promote orderly growth, preserve the quality of Coeur d'Alene, protect the environment, promote economic prosperity and foster the safety of its residents.

E-20	D 14	\sim A I I	$T \cap$		LD.
ว:งบ	P.IVI	. CALL	10	URL	JER:

<u>5:30 F</u>	M. CALL TO C	DRDER:
<u>ROLL</u>	CALL: Jorda	n, Fleming, Ingalls, Luttropp, Messina, Rumpler, Ward
<u>APPR</u>	OVAL OF MINU	JTES:
July 1	1, 2015	
<u>PUBL</u>	IC COMMENTS	<u>}:</u>
STAF	COMMENTS:	
OTHE	<u>R:</u>	
Appro	val of findings fo	or ZC-2-15, 1020 E. Timber Lane
<u>ADMII</u>	NISTRATIVE:	
1.	Applicant: Location: Request:	Lake Forest, LLC 1555 W. Hanley Avenue Modification to phasing plan for Lake Forest West ADMINISTRATIVE, (I-2-15)
<u>PUBL</u>	IC HEARINGS:	7.5 Mil 116 117 (1 2 16)
1.	Applicant: Location: Request:	Ryan Davis 930 N. 15 th Street A proposed Community Organization special use permit in the R-12 zoning district. QUASI-JUDICIAL, (SP-3-15)
<u>PRES</u>	ENTATION:	, (6. 6. 6. 7.
Fort G	rounds neighbo	rhood – Denny Davis, Patty Jester and Ann Melbourn.
<u>ADJO</u>	URNMENT/CO	NTINUATION:
to con	tinue meeting to	, seconded by,,, at p.m.; motion carried unanimously. ,seconded by, to adjourn meeting; motion carried unanimously.

^{*}The City of Coeur d'Alene will make reasonable accommodations for anyone attending this meeting who requires special assistance for hearing, physical or other impairments. Please contact Shana Stuhlmiller at (208)769-2240 at least 24 hours in advance of the meeting date and time.



PLANNING COMMISSION MINUTES JULY 14, 2015 LOWER LEVEL – COMMUNITY ROOM 702 E. FRONT AVENUE

COMMISSIONERS PRESENT: STAFF MEMBERS PRESENT:

Brad Jordan, Chairman Lynn Fleming Michael Ward Peter Luttropp Tom Messina, Vice Chair Lewis Rumpler Jon Ingalls Hilary Anderson, Community Planning Director Sean Holm, Planner Tami Stroud, Planner Shana Stuhlmiller, Public Hearing Assistant Warren Wilson, Deputy City Attorney

COMMISSIONERS ABSENT:

None

CALL TO ORDER:

The meeting was called to order by Chairman Jordan at 5:30 p.m.

APPROVAL OF MINUTES:

Motion by Ingalls, seconded by Ward, to approve the minutes of the Planning Commission meeting on June 3, 2015, June 9, 2015, and June 18, 2015. Motion approved.

STAFF COMMENTS:

Ms. Anderson announced that on Thursday, July 16th at Riverstone's Park, representatives from Coeur d'Alene 2030, and The City Planning Department will host a table to answer questions regarding the workshops on East Sherman and have people vote for "easy wins". She stated last Friday Sean Holm, City Planner, attended a youth workshop at Gizmo to explain the planning process and gave a poll to take regarding East Sherman. She announced that in a couple of weeks, interviews will be scheduled for the new planner position. She stated that the Design Review Commission has requested a joint workshop with the Planning Commission and that staff will look at dates available to send out a "Doodle" poll with a few available dates for the commission to choose from.

ADMINISTRATIVE ITEM:

1. Applicant: Dick Stauffer

Request: To request an extension for Lilac Glen

(SP-4-14) (S-6-14) and (PUD-3-14)

Ms. Anderson presented the staff report and gave a brief history of the project. She explained that the representatives of this project have submitted a letter for a one-year extension for the PUD, Subdivision and Special Use Permit that will expire at the end of this month.

Commissioner Ingalls explained that when he was part of the City team, he remembered working on this ordinance when the economy took a down-turn. This ordinance was a great tool for the developers to use to allow more time so the developer would not lose the project.

Motion by Ingalls, seconded by Luttropp, to approve Item's SP-4-14, S-6-14 and PUD-3-14. Motion approved.

PUBLIC HEARINGS:

1. Applicant: Martin Unruh

Location: 1020 E. Timber Lane

Request: A proposed zone change from R-3 (Residential at 3 units/acre) to

R-8 (Residential at 8 units/acre) zoning district.

QUASI-JUDICIAL (ZC-2-15)

Planner Stroud presented the staff report and answered questions from the Commission.

Commissioner Ingalls commented on page nine of the staff report listing the uses allowed in both the R-3 and R-8 zoning districts. He feels after comparing the two that in the R-8 zoning district the applicant would be allowed to build pocket housing, duplexes and other uses. He stated that if left an R-3, these uses are not allowed. He feels this is something to consider.

Commissioner Messina inquired how many units the applicant can build on the property if an R-8 zone is approved.

Ms. Stroud stated that the applicant could put eight units on the property.

Public testimony open:

Martin Unruh, applicant, Athol, stated that when he bought this property, he was told that it was already zoned R-8. He feels we are lacking affordable housing in this area and if approved, would like to build something that would fill that need. He asked if the commission had any questions.

The commission did not have any questions for the applicant.

Sandra Breckenridge, Coeur d'Alene, stated that she owns a house on Day Road and one of the reasons why they bought in this area is because it's so quiet. She feels if this request is approved it will change the character of the neighborhood.

Michael Clark, Coeur d'Alene, stated he bought his house because it was located on a dead-end road. He stated that in this area, water pressure has been a problem and feels that the addition of more homes would greatly affect this problem.

Bob Sandau, Coeur d'Alene, stated he is opposed and concerned with how traffic will ingress and egress into the property.

Cindy Mitchell, Coeur d'Alene, stated that she has lived in this area for 29 years and is not against affordable housing, but not on this street. She explained that this is a quiet street and in the past has had issues with noise from the rental duplex on the corner.

Elsa Powers, Coeur d'Alene, stated that she is opposed because of the added traffic and how parking is limited since the street is narrow. She is also worried about her property values if this is approved.

Wanda Pearly, Coeur d'Alene, stated that she is not against low-income housing and recently found out there are 11 sex offenders living in this area, and if the applicant is allowed to build it would cause problems on this street.

Donna Souza, Coeur d'Alene, stated they built their house in 1996, and chose this street on how unique this neighborhood is, but feels if this request is approved, it will change the character of the neighborhood.

Mark Souza, Coeur d'Alene, stated he is opposed to the request and is concerned about traffic.

Roy Martin, Coeur d'Alene, stated he has lived in his residence for 70 years and is concerned with the amount of traffic that could affect the safety of the children who live in this area.

Carol Taylor, Coeur d'Alene, stated if this is approved, feels that her quality of life and home values will be affected.

Cody Taylor, Coeur d'Alene, stated that he is concerned with the amount of noise once construction begins.

Nancy Ellifson, Coeur d'Alene, is opposed to this request because of traffic.

Nathan Cervantes, Coeur d'Alene, stated he is opposed to the amount of traffic this project will generate if approved.

Rick Bennett, Coeur d' Alene, stated he is opposed because of the impact new homes will have on the water pressure, which is already bad.

Rebuttal:

Mr. Unruh explained that when he bought the property, he was told there is a six-inch water line through the property, which would be sufficient for any type of building he chose in the future. He stated that he feels everyone is enjoying this vacant property and it's unrealistic to think that it will remain vacant.

Commissioner Ingalls commented after hearing previous testimony and looking at the findings that need to be done, that there are two findings that will not support this request. He stated before he makes the motion would like staff to prepare the findings to deny the request.

Motion by Ingalls, seconded by Messina, to deny Item ZC-2-15. Motion approved.

ROLL CALL:

Commissioner Fleming	Voted	Aye
Commissioner Ingalls	Voted	Aye
Commissioner Messina	Voted	Aye
Commissioner Luttropp	Voted	Aye
Commissioner Rumpler	Votes	Aye
Commissioner Ward	Voted	Aye

Motion to deny carried by a 6 to 0 vote.

 Applicant: CDA Enterprises, LLC Location: 3502 N. Fruitland Lane

Request: A proposed zone change from R-17 (Residential at 17units/acre) to

C-17 (Commercial at 17units/acre) zoning district

QUASI-JUDICIAL (ZC-4-15)

Planner Holm presented the staff report. There were no questions for staff.

Public testimony open:

Paul Delay, applicant, Spokane, stated that in the past, working with the city has been a win/win partnership. He explained that this request intends to build some type of retail or an office building on this pad. He asked if the commission had any questions.

There were no questions for the applicant.

Linda Keaton, Coeur d'Alene, stated that she lives in the mobile home park next to Golden Corral and is concerned with the construction process for the project. She explained that recently there was a small earthquake in the area and that some of the screws came lose that were holding up her siding on her trailer, and hopes that the vibration from the construction site won't affect her property.

Public testimony closed.

Motion by Messina, seconded by Rumpler, to approve Item ZC-4-14. Motion approved.

ROLL CALL:

Commissioner Fleming	Voted	Aye
Commissioner Ingalls	Voted	Aye
Commissioner Messina	Voted	Aye
Commissioner Luttropp	Voted	Aye
Commissioner Rumpler	Votes	Aye
Commissioner Ward	Voted	Aye

Motion to approve carried by a 6 to 0 vote.

ADJOURNMENT:

Motion by Messina, seconded by Fleming, to adjourn the meeting. Motion approved.

The meeting was adjourned at 7:16 p.m.

Prepared by Shana Stuhlmiller, Public Hearing Assistant

OTHER

BUSINESS

COEUR D'ALENE PLANNING COMMISSION FINDINGS AND ORDER

A. INTRODUCTION

This matter having come before the Planning Commission on, July 14, 2015, and there being present a person requesting approval of ZC-2-15, a request for a zone change from R-3 (Residential at 3 units/acre) to R-8 (Residential at 8 units/acre).

APPLICANT: MARTIN UNRUH

LOCATION: +/- 2.05 ACRE PARCEL ON THE SOUTH SIDE OF TIMBER LANE AND EAST

OF N. HONEYSUCKLE DRIVE

B. FINDINGS: JUSTIFICATION FOR THE DECISION/CRITERIA, STANDARDS AND FACTS RELIED UPON

(The Planning Commission may adopt Items B1-through7.)

- B1. That the existing land uses are single and multi-family.
- B2. That the Comprehensive Plan Map designation is Stable Established.
- B3. That the zoning is R-8 (Residential at 8 units/acre).
- B4. That the notice of public hearing was published on, June 27, 2015, which fulfills the proper legal requirement.
- B5. That the notice of public hearing was posted on the property on, July 1, 2015, which fulfills the proper legal requirement.
- B6. That 108 notices of public hearing were mailed to all property owners of record within threehundred feet of the subject property on June 26, 2015.
- B7. That public testimony was heard on July 14, 2015 including the following:

Tami Stroud, Planner:

Ms. Stroud gave the staff report. She explained the Comprehensive Plan designation for the property and discussed the land use history for the area. She noted that additional right of way would need to be dedicated to provide access and that water in this area is served by Hoffman Water Association.

Martin Unruh, Owner:

Mr. Unruh testified that he purchased the property believing that it was zoned R-8. As such, he would like to zone the property R-8, which he feels is compatible with the surrounding area. He indicated that he had no immediate plans for the property. Mr. Unruh explained that when he bought the property was told there is a six-inch water line through this property which would be sufficient for any type of building he chooses in the future. He stated that he feels everyone is enjoying this vacant piece of property and unrealistic to think that it will stay vacant.

Sandra Breckenridge:

Ms. Brekenridge testifies that she owns a house on Day Road and one of the reasons why they bought in this area is because it's so quiet. She feels if this request is approved will change the character of the neighborhood.

Michael Clark:

Mr. Clark testified that he bought the house because the house was located on a dead end road. He stated that in this area water pressure has been a problem and feels that the addition of more homes would greatly affect this problem.

Bob Sandau:

Mr. Sandau testified that he is opposed and concerned with how traffic will gain ingress/egress into the property.

Cindy Mitchell:

Ms. Mitchell testified that she has lived in this area for 29 years and is not against affordable housing, but not on this street. She explained that this is a quiet street and in the past has had issues with noise from the duplex on the corner that is a rental.

Elsa Powers:

Ms. Powers testified that she is opposed because of the added traffic and how parking is limited since the street is narrow. She is also worried about her property values if this is approved.

Wanda Pearly:

Ms. Pearly testified that she is not against low income housing and recently found out there is 11 sex offenders living in this area and if the applicant is allowed to build the problems it would cause on this street.

Donna Souza:

Ms. Souza testified that they built their house in 1996 and chose this street on how unique this neighborhood is, but feels if this request is approved, will change the character of the neighborhood.

Mark Souza:

Mr. Souza testified that he is opposed to the request and concerned about traffic.

Roy Martin:

Mr. Martin testified that he has lived in his residence for 70 years and concerned with the amount of traffic that could affect the safety of the children who live in this area.

Carol Taylor:

Ms. Taylor testified that she feels that her quality of life and home values will be affected.

Cody Taylor:

Mr. Taylor testified that he is concerned with the amount of noise once construction begins.

Nancy Ellifson:

Ms. Ellifson testified that she is opposed to this request because of traffic.

Nathan Cervantes:

Mr. Cervantes testified that he is opposed to the amount of traffic this project will generate if approved.

Rick Bennett:

Mr. Bennett testified that he is opposed because of the impact new homes will have on the water pressure, which is already bad.

B8. That this proposal **is not** in conformance with the Comprehensive Plan policies as follows:

The subject property is designated as NE Prairie/ Stable Established. Stable Established areas are areas where the character of neighborhoods has largely been established and, in general, should be maintained. The street network, the number of building lots and general land use are not expected to change greatly within the planning period.

The Comprehensive Plan anticipates future development in the NE Prairie area will provide a stable established housing area with a mix of zoning districts with an overall density approaching three to four residential units per acre (3-4:1), however, pockets of higher density housing and multi-family units are anticipated in compatible areas.

In this instance, the current R-3 zoning is consistent with the projections outlined in the Comprehensive Plan. The increased density of the R-8 can be compatible with the Plan if compatible with surrounding areas. Here we cannot find that the area is compatible, even though some properties in the area were zoned R-8 prior to the adoption of the current Plan. We reach this conclusion based on the limited street access to the site and concerns with water availability to the site.

B9. That public facilities and utilities **are not** available and adequate for the proposed use.

Based on the staff report we find that stormwater and wastewater facilities are adequate to service the range of proposed uses that would be allowed in the proposed zone. The staff report indicates that the road frontages on both sides of the property are substandard. However, the applicant would be required to bring both streets up to city standards with future development. Given that, we find that there is adequate public street access. With regard to water service, the record is silent on whether the Hoffman Water Association could provide water service for any additional development of this property and there was significant testimony that water service in the area is inadequate today. This also implicates the ability to provide adequate Fire protection for further development of this property. As such, we find that adequate public facilities are not available to support the requested zone change.

B10. That the physical characteristics of the site **does** make it suitable for the request at this time.

Based on the staff report, we find that the site is generally flat with residential uses adjacent. There are no topographical or other physical constraints that would make the subject property unsuitable for the request. As such, we find that this finding is satisfied.

B11. That the proposal **would** adversely affect the surrounding neighborhood with regard to traffic, neighborhood character, **and** existing land uses.

Although there is no proposed use at this time, the proposed rezoning would, in theory, allow other uses that could generate additional traffic. Residential development on the subject properties, per the ITE Traffic Generation Manual would generate 9.55 trips per day for single family and 6.65 trips per day for multi-family (pocket) type housing. Therefore, the number of daily trips could range from 19 – 100 trips per day depending upon the extent of the development (2 residences – 15 residences). Given the limited street access to the site, we find that this level of traffic access will have an adverse impact on the surrounding neighborhood.

C. ORDER: CONCLUSION AND DECISION

The Planning Commission, pursuant to the aforementioned, finds that the request of MARTIN UNRUH for a zone change, as described in the application should be **denied**.

Special conditions applied are as follows:

Motion by Ingalls, seconded by Messina, to adopt the foregoing Findings and Order.

ROLL CALL:

Commissioner Fleming	Voted	Yes
Commissioner Ingalls	Voted	Yes
Commissioner Luttropp	Voted	Yes
Commissioner Messina	Voted	Yes
Commissioner Rumpler	Voted	Yes
Commissioner Ward	Voted	Yes

Motion to deny carried by a 6 to 0 vote.

CHAIRMAN	 N BRA	D JOR	DAN



N

MEMORANDUM

DATE: AUGUST 11, 2015

TO: PLANNING COMMISSION

FROM: PLANNING DEPARTMENT

RE: I-2-15 INTERPRETATION OF:

S-1-14.m – Lake Forest West 1st Addition – Amended Phasing Plan

DECISION POINT:

Drew Dittman P.E. is requesting a change to the phasing plan for Lake Forest West 1st Addition Preliminary Plat which was approved on May 12, 2015 to respond to market demand for housing. The preliminary plat itself is not proposed to be altered or modified.

HISTORY:

On January 14, 2014, the Coeur d'Alene Planning Commission held a public hearing on an annexation request of 54.9 acres with proposed zoning of R-8 and C-17 (A-1-14) and the proposed 176-lot preliminary plat for Lake Forest West with R-8 zoning, a 2.96 acre commercial lot, an open space/trail system through the development, and 6 phases of development (S-1-14). The requests were both approved.

On May 12, 2015, the Coeur d'Alene Planning Commission held a public hearing on the preliminary plat approval (modification) for Lake Forest West 1st Addition which requested alteration of the density of this phase of the subdivision by adding 18 residential lots and increasing the total number of residential lots to 193, which is consistent with density permitted in the R-8 zoning district, and a small shift in overall phasing. The request was approved.

REQUEST FOR INTERPRETATION:

Please see the interpretation request letter attached from the applicant as well as the revised phasing plan showing the addition of Phase 2A and 2B and the revised utility plan.

PERFORMANCE ANALYSIS:

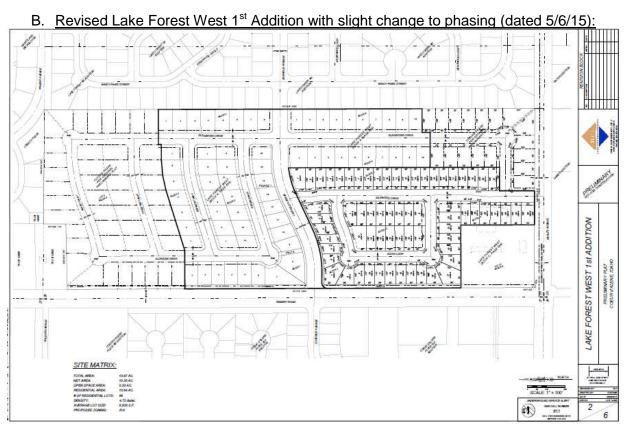
Legal and planning staff has determined that the Planning Commission may interpret if the request is consistent with the original approvals.

The applicant has contacted city staff to discuss the changes as outlined in his letter. The proposed phasing alteration satisfies Water, Wastewater, Fire, and Engineering Department requirements. Access and utility easements will be extended as required for the utility infrastructure.

The approved phasing plan, the revised plan for Lake Forest West 1st Addition, and the proposed phasing plan and proposed phased utility plan are provided on the following pages.

A. Approved Phasing Plan for Lake Forest West (dated 12/17/2013):

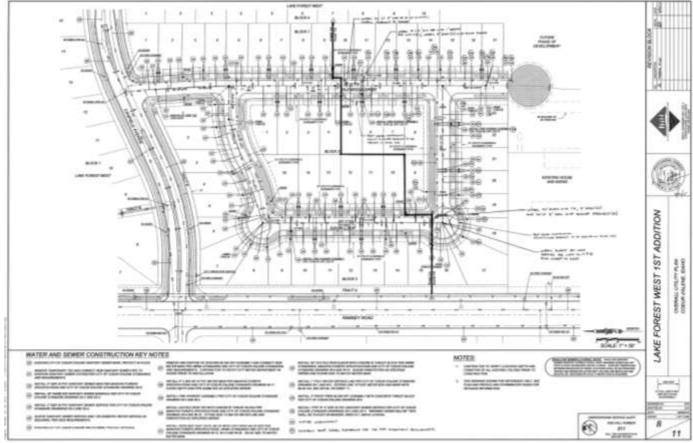




C. Proposed Phasing Plan (dated 7/22/15):



D. Proposed Phased Utility Plan (dated 6/9/15):



DECISION POINT RECOMMENDATION:

Approve or deny the requested changes to the approved phasing plan.

July 22, 2015



City of Coeur d'Alene Planning Department 710 E. Mullan Avenue Coeur d'Alene, Idaho 83815

ATTN: Ms. Hilary Anderson

Community Planning Director

RE: Lake Forest West 1st Addition Amended Phasing Plan

Dear Hilary:

The purpose of this letter is to formally request an amendment to the approved Phasing Plan for the above referenced project on behalf of Lake Forest West, LLC. The phasing plan is being amended to respond to market demand for housing. The Preliminary Plat itself is not proposed to be altered or modified.

Attached is a revised phasing plan showing the addition of Phase 2A and Phase 2B. Also attached is a revised Utility Plan that that addresses comments previously received from the various City Departments, including water, wastewater, engineering and the fire department. Access and utility easements will be extended as required for the utility infrastructure as we would with any phased project.

Thank you for your time and consideration in this matter. Please feel free to contact me with any questions or comments that you may have.

Regards,

Drew C. Dittman, PE

Principal

cc:

Mr. Mike Fitzgerald – Lake Forest West, LLC Mr. Del Kerr – Lake Forest West, LLC

3909 N. Schreiber Way, Suite 4 · Coeur d'Alene, Idaho 83815 · tel: 208.676.0230 · www.lakecityengineering.com

PLANNING COMMISSION STAFF REPORT

FROM: SEAN E. HOLM, PLANNER

DATE: AUGUST 11, 2015

SUBJECT: SP-3-15 – REQUEST FOR A COMMUNITY ORGANIZATION SPECIAL USE

PERMIT IN A R-12 ZONING DISTRICT

LOCATION: A +/- 7.688 ACRE PARCEL KNOWN AS E. 930 N. 15TH STREET (LAKES

MIDDLE SCHOOL)

APPLICANT/OWNER:

Ryan Davis SD# 271 (Brian Wallace) 505 E. Front 1400 N. Northwood Ct. Cœur d'Alene, ID 83814 Cœur d'Alene, ID 83814

DECISION POINT

Ryan Davis, Executive Director of the Boys & Girls Club of Kootenai County is requesting approval of a community organization special use permit in an R-17 (Residential at 17 units/acre) zoning district to allow for the construction/operation of a Boys & Girls Club on the current Lakes Middle School grounds.

GENERAL INFORMATION:

Aerial photo:



SP-3-15 AUGUST 11, 2015 PAGE 1

PERFORMANCE ANALYSIS:

The requested community organization use is allowed by Special Use Permit in the R-12 zone.

17.05.200: PERMITTED USES; SPECIAL USE PERMIT:

Permitted uses by special use permit in an R-12 district shall be as follows:

Boarding house

Childcare facility

Commercial film production

Commercial recreation

Community assembly

Community education

Community organization

Convenience sales

Essential service (aboveground)

Group dwelling - detached housing

Handicapped or minimal care facility

Juvenile offenders facility

Noncommercial kennel

Religious assembly

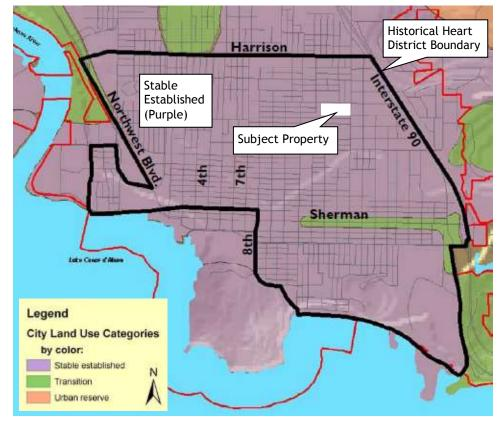
Restriction to single-family only

Two (2) unit per gross acre density increase

Finding #B8A: That this proposal (is) (is not) in conformance with the Comprehensive Plan policies.

- 1. The subject property is within the existing city limits.
- The City Comprehensive Plan Map designates this area as Historical Heart: Stable Established.

Land Use: NE Prairie



Stable Established:

These areas are where the character of neighborhoods has largely been established and, in general, should be maintained. The street network, the number of building lots, and general land use are not expected to change greatly within the planning period.

SP-3-15 AUGUST 11, 2015 PAGE 2

Historical Heart Today:

The historical heart of Coeur d'Alene contains a mix of uses with an array of historic residential, commercial, recreational, and mixed uses. A traditional, tree-lined, small block, grid style street system with alleys is the norm in this area. Neighborhood schools and parks exist in this location and residents have shown support for the long term viability of these amenities. Focusing on multimodal transportation within this area has made pedestrian travel enjoyable and efficient.

Widely governed by traditional zoning, there are pockets of infill overlay zones that allow development, based on Floor Area Ratio (FAR). Many other entities and ordinances serve this area to ensure quality development for generations to come.

Numerous residential homes in this area are vintage and residents are very active in local policy-making to ensure development is in scale with neighborhoods.

Historical Heart Tomorrow:

Increased property values near Lake Coeur d'Alene have intensified pressure for infill, redevelopment, and reuse in the areas surrounding the downtown core. Stakeholders must work together to find a balance between commercial, residential, and mixed use development in the Historic Heart that allows for increased density in harmony with long established neighborhoods and uses. Sherman Avenue, Northwest Boulevard, and I-90 are gateways to our community and should reflect a welcoming atmosphere.

Neighborhoods in this area, Government Way, Foster, Garden, Sanders Beach, and others, are encouraged to form localized groups designed to retain and increase the qualities that make this area distinct.

The characteristics of Historical Heart neighborhoods will be:

- That infill regulations providing opportunities and incentives for redevelopment and mixed use development will reflect the scale of existing neighborhoods while allowing for an increase in density.
- Encouraging growth that complements and strengthens existing neighborhoods, public open spaces, parks, and schools while providing pedestrian connectivity.
- Increasing numbers of, and retaining existing street trees.
- · That commercial building sizes will remain lower in scale than in the downtown core.

Significant Comprehensive Plan policies for consideration:

Objective 1.11-Community Design:

Employ current design standards for development that pay close attention to context, sustainability, urban design, and pedestrian access and usability throughout the city.

Objective 1.12-Community Design:

Support the enhancement of existing urbanized areas and discourage sprawl.

Objective 1.14-Efficiency:

Promote the efficient use of existing infrastructure, thereby reducing impacts to undeveloped areas.

Objective 2.05

Pedestrian & Bicycle Environment:

Plan for multiple choices to live, work, and recreate within comfortable walking/biking distances.

Objective 3.05-Neighborhoods:

Protect and preserve existing neighborhoods from incompatible land uses and developments.

Objective 3.07

Neighborhoods:

Emphasize a pedestrian orientation when planning neighborhood preservation and revitalization.

Objective 3.12

Education:

Support quality educational facilities throughout the city, from the pre-school through the university level.

Objective 3.16

Capital Improvements:

Ensure infrastructure and essential services are available for properties in development.

Objective 3.18

Transportation:

Provide accessible, safe and efficient traffic circulation for motorized, bicycle and pedestrian modes of transportation, requesting input from authoritative districts and neighboring communities when applicable.

Objective 4.01-City Services:

Make decisions based on the needs and desires of the citizenry.

Objective 4.06-Public Participation:

Strive for community involvement that is broad-based and inclusive, encouraging public participation in the decision making process.

Evaluation:

The Planning Commission must determine, based on the information before them, whether the Comprehensive Plan policies do or do not support the request. Specific ways in which the policy is or is not supported by this request should be stated in the finding.

Finding #B8B: The design and planning of the site (is) (is not) compatible with the location, setting, and existing uses on adjacent properties.

<u>The following code items will be required at time of permit</u> to mitigate the proximity of a civic use abutting a residential use:

17.06.830: BUFFER YARD REGULATIONS:

A. Definition: A "buffer yard" is a landscape area which serves to physically and/or visually separate land uses having incompatible facilities, activities, or differing intensities of use. For the purposes of buffer yard regulations, a display lot as defined in section 17.44.020 of this title shall not be construed to be a parking lot.

- B. Applicability: A buffer yard is required as follows:
 - 1. When a commercial, civic, or manufacturing use abuts a residential use.

Application No.	Buffer Yard Requirement
1, 4	5 feet wide, 5 feet high, or a 5 foot fence

17.05.245: NONRESIDENTIAL SITE PERFORMANCE STANDARDS; MINIMUM YARD: Minimum yard requirements for nonresidential activities in an R-12 district shall be as follows:

A. Front: The front yard requirement shall be twenty feet (20').

B. Side, Interior: The interior side yard requirement shall be twenty five feet (25').

C. Side, Street: The street side yard requirement shall be twenty five feet (25').

D. Rear: The rear yard requirement shall be twenty five feet (25'). However,

the required rear yard will be reduced by one-half (1/2) when

adjacent to public open space

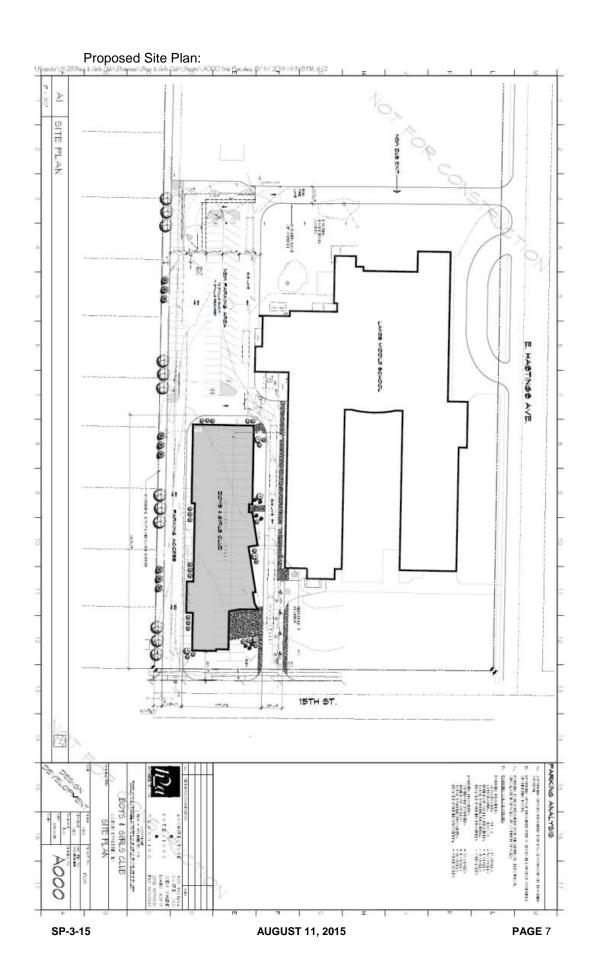
Site Photos:

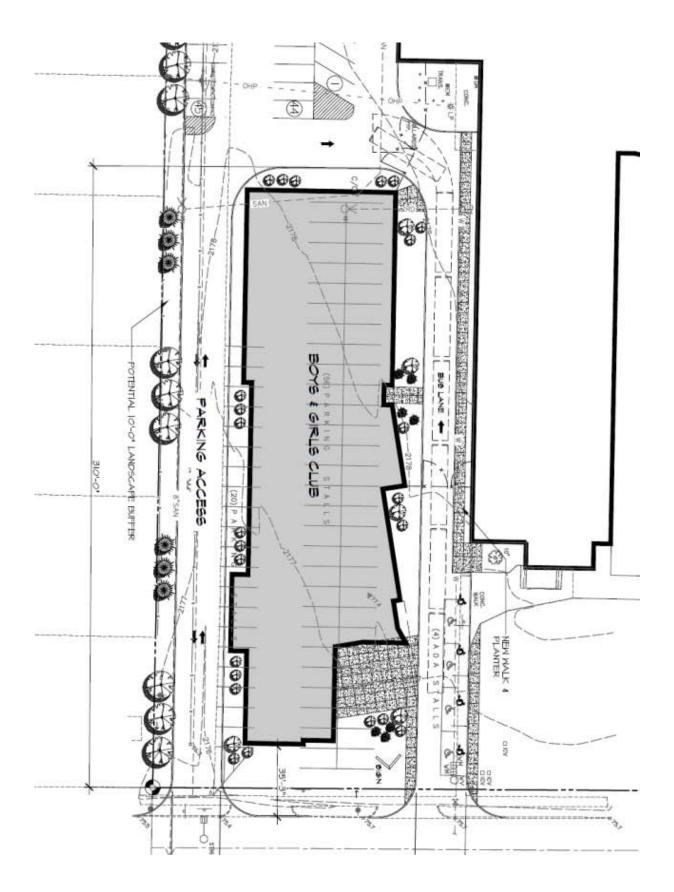


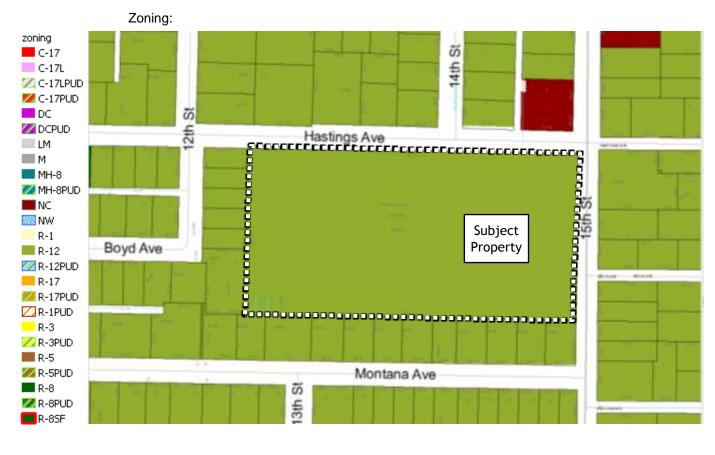
SP-3-15 AUGUST 11, 2015 PAGE 5

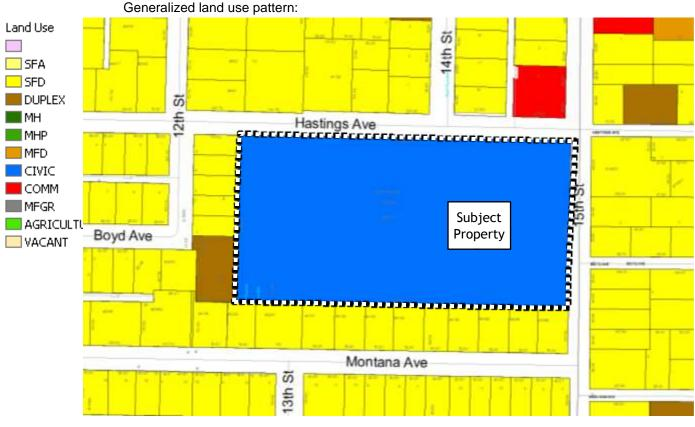












Existing land uses in the area include Residential (single-family, duplex, & multi-family) civic (community education), and commercial (service).

The subject property is a community education civic use known as Lakes Middle School.

Evaluation:

The Planning Commission must determine, based on the information before them, whether the design and planning of the site is or is not compatible with the location, setting, and existing uses on adjacent properties. Specific ways in which the policy is or is not supported by this request should be stated in the finding.

Finding #B8C: The location, design, and size of the proposal are such that the development (will) (will not) be adequately served by existing streets, public facilities and services.

STORMWATER:

There is no change to the impervious are on the subject property, therefore, per City Code, since the area is currently totally impervious, and, it will remain in that state, there are no requirements to alter the stormwater drainage for the subject property.

City Code requires a stormwater management plan to be submitted at the time of building permit.

- Submitted by Chris Bates, Engineering Project Manager

TRAFFIC:

The ITE Trip Generation Manual estimates the project may generate approximately 35 trips per day. This trip figure is from the ITE Trip Generation Manual and is based on the number of employees (7) on the site.

- Submitted by Chris Bates, Engineering Project Manager

STREETS:

The adjacent and/or connecting streets will accommodate the traffic volume. The application states that the use is after school hours, therefore, its use period is after peak hours, and, traffic on the adjoining streets is greatly diminished.

- Submitted by Chris Bates, Engineering Project Manager

WATER:

Water service is available from a 12" water main located in 15th Street. Appropriate fees for new services/meters will be assessed as part of the building permit process.

- Submitted by Jim Markley, Water Superintendent

WASTEWATER:

Based on the proposed use, the Wastewater Utility presently has the capacity and willingness to serve this project.

The school district property is already connected to the public sewer along the southern property line within an easement. Sewer Policy # 716 only permits one sewer service connection to the public sewer system per each legally recognized parcel. A separate additional connection will not be permitted. This follows the One Parcel...One Service Rule. The new facility is required to connect to the existing school's sewer lateral.

Per Ordinance 13.08, monthly sewer rates are based on monthly water consumption readings. This must be separate from the existing water meter already serving the school.

-Submitted by Mike Becker, Utility Project Manager

FIRE:

The Fire Department works with the Engineering and Water Departments to ensure the design of any proposal meets mandated safety requirements for the city and its residents:

Fire department <u>access</u> to the site (Road widths, surfacing, maximum grade and turning radiuses), in addition to, fire <u>protection</u> (Size of water main, fire hydrant amount and placement, and any fire line(s) for buildings requiring a fire sprinkler system) will be reviewed during building permit review, utilizing the currently adopted International Fire Code (IFC) for compliance.

-Submitted by Bobby Gonder, Fire Inspector

Evaluation:

The Planning Commission must determine, based on the information before them, whether the location, design, and size of the proposal are such that the development will or will not be adequately served by existing streets, public facilities and services. Specific ways in which the policy is or is not supported by this request should be stated in the finding.

Ordinances and Standards Used:

- 2007 Comprehensive Plan
- Municipal Code
- Idaho Code
- Wastewater Treatment Facility Plan
- Water and Sewer Service Policies
- Urban Forestry Standards
- Transportation and Traffic Engineering Handbook, I.T.E.
- Manual on Uniform Traffic Control Devices

PROPOSED CONDITIONS:

Wastewater

- 1. The new facility is required to connect to the existing school's sewer lateral.
- 2. A separate water meter for the proposed building will be required for sewer billing purposes.

ACTION ALTERNATIVES:

The Planning Commission must consider this request and make appropriate findings to approve, deny or deny without prejudice. The findings worksheet is attached.

APPLICANT'S NARRATIVE

risplace and service of the planning commission is required to make Finding to approving a special use permit, the Planning Commission is required to make Finding to the Special use permit is granted. The BURDEN OF PROOF for why the special hit is necessary rests on the applicant. Your narrative should address the following point additional pages if necessary): A. A description of your request; A new Boys and Girls Club including new Gym to be shared with Lakes Middle School B. Explain how your request conforms to the 2007 Comprehensive Plan; Similar to existing use. Gym to be shared. Club used after school hours so no increase in use/occupancy C. Explain how the design and planning of the site is compatible with the location, setting and existing uses on adjacent properties; See above. Exterior to have some complimentary materials to existing school building.	TIFICATIO	
to approving a special use permit, the Planning Commission is required to make Findiact. Findings of Fact represent the official decision of the Planning Commission and spethe special use permit is granted. The BURDEN OF PROOF for why the special nit is necessary rests on the applicant. Your narrative should address the following potch additional pages if necessary): A. A description of your request; A new Boys and Girls Club including new Gym to be shared with Lakes Middle School B. Explain how your request conforms to the 2007 Comprehensive Plan; Similar to existing use. Gym to be shared. Club used after school hours so no increase in use/occupancy C. Explain how the design and planning of the site is compatible with the location, setting and existing uses on adjacent properties; See above. Exterior to have some complimentary materials to		DN:
to approving a special use permit, the Planning Commission is required to make Findiact. Findings of Fact represent the official decision of the Planning Commission and spethe special use permit is granted. The BURDEN OF PROOF for why the special lit is necessary rests on the applicant. Your narrative should address the following potch additional pages if necessary): A. A description of your request; A new Boys and Girls Club including new Gym to be shared with Lakes Middle School B. Explain how your request conforms to the 2007 Comprehensive Plan; Similar to existing use. Gym to be shared. Club used after school hours so no increase in use/occupancy C. Explain how the design and planning of the site is compatible with the location, setting and existing uses on adjacent properties; See above. Exterior to have some complimentary materials to	osed Activ	ity Group(s): Community organization.
new Gym to be shared with Lakes Middle School B. Explain how your request conforms to the 2007 Comprehensive Plan; Similar to existing use. Gym to be shared. Club used after school hours so no increase in use/occupancy C. Explain how the design and planning of the site is compatible with the location, setting and existing uses on adjacent properties; See above. Exterior to have some complimentary materials to	to approv ct. Findir the speci it is nece	ing a special use permit, the Planning Commission is required to make Find gs of Fact represent the official decision of the Planning Commission and special use permit is granted. The BURDEN OF PROOF for why the special escary rests on the applicant. Your narrative should address the following permits on the applicant.
B. Explain how your request conforms to the 2007 Comprehensive Plan; Similar to existing use. Gym to be shared. Club used after school hours so no increase in use/occupancy C. Explain how the design and planning of the site is compatible with the location, setting and existing uses on adjacent properties; See above. Exterior to have some complimentary materials to	A. A de	scription of your request; A new Boys and Girls Club including
Similar to existing use. Gym to be shared. Club used after school hours so no increase in use/occupancy C. Explain how the design and planning of the site is compatible with the location, setting and existing uses on adjacent properties; See above. Exterior to have some complimentary materials to	new G	m to be shared with Lakes Middle School
setting and existing uses on adjacent properties; See above. Exterior to have some complimentary materials to	Simil	ar to existing use. Gym to be shared. Club used after
	100	
	setting a See al exist	ain how the location, design, and size of the proposal will be adequately serve
by existing streets, public facilities and services; All public services are existing on site. Existing streets	See all exist. D. Expl by exist	ain how the location, design, and size of the proposal will be adequately serving streets, public facilities and services;



COEUR D'ALENE PLANNING COMMISSION FINDINGS AND ORDER

A. INTRODUCTION

> This matter having come before the Planning Commission on August 11, 2015, and there being present a person requesting approval of ITEM: SP-3-15, a request for a Community Organization

Special Use Permit in the R-12 zoning district.

APPLICANT: RYAN DAVIS

LOCATION: A +/- 7.688 ACRE PARCEL KNOWN AS E. 930 N. 15TH STREET

B. FINDINGS: JUSTIFICATION FOR THE DECISION/CRITERIA, STANDARDS AND FACTS

RELIED UPON

(The Planning Commission may adopt Items B1 to B7.)

B1. That the existing land uses are Residential (single-family, duplex, & multi-family) civic

(community education), and commercial (service).

B2. That the Comprehensive Plan Map designation is Historical Heart: Stable Established

B3. That the zoning is R-12.

B4. That the notice of public hearing was published on, July 25, 2015, which fulfills the proper

legal requirement.

B5. That the notice of public hearing was posted on the property on, July 29, 2015, which fulfills

the proper legal requirement.

B6. That 138 notices of public hearing were mailed to all property owners of record within three-

hundred feet of the subject property on July 24, 2015.

B7. That public testimony was heard on August 11, 2015.

B8. Pursuant to Section 17.09.220, Special Use Permit Criteria, a special use permit may be

approved only if the proposal conforms to all of the following criteria to the satisfaction of the

Planning Commission:

- B8A. The proposal (is) (is not) in conformance with the comprehensive plan, as follows:
- B8B. The design and planning of the site (is) (is not) compatible with the location, setting, and existing uses on adjacent properties. This is based on

Criteria to consider for B8B:

- Does the density or intensity of the project "fit " the surrounding area?
- 2. Is the proposed development compatible with the existing land use pattern i.e. residential, commercial, residential w churches & schools etc?
- 3. Is the design and appearance of the project compatible with the surrounding neighborhood in terms of architectural style, layout of buildings, building height and bulk, off-street parking, open space, and landscaping?
- B8C The location, design, and size of the proposal are such that the development (will)

 (will not) be adequately served by existing streets, public facilities and services. This is based on

Criteria to consider B8C:

- Is there water available to meet the minimum requirements for domestic consumption & fire flow?
- 2. Can sewer service be provided to meet minimum requirements?
- 3. Can police and fire provide reasonable service to the property?

C. ORDER: CONCLUSION AND DECISION

The Planning Commission, pursuant to the aforementioned, finds that the request of special use permit, as described in the application should be **(approved)(denied)(denied without prejudice).** Special conditions applied are as follows:

Wastewater

		t to the existing school's sewer lateral. sed building will be required for sewer billing
Motion by	, seconded by	, to adopt the foregoing Findings and Order.
ROLL CALL:		
Commissioner Fleming Commissioner Ingalls Commissioner Luttropp Commissioner Messina Commissioner Rumpler Commissioner Ward Chairman Jordan	Vote Vote Vote Vote	d d d d d d d
		u (lie breaker)
Commissioners	were absent.	
Motion to	carried by a	to vote.

CHAIRMAN BRAD JORDAN